



Restoration Advisory Board Horsham Air Guard Station

Keith Freihofer NGB/A4OR 12 December 2018

Environmental Restoration Program Sites









Air Force Reserve ST-01 POL



- Former Air Force Reserve Petroleum Tank Area
 - Originated from a jet fuel spill in the 1970's
 - Injections of persulfate and Epsom salt replaced the biosparge system in 2016
 - Petroleum tanks were dismantled in 2016
 - Disposed 175 tons of petroleum impacted soil at licensed facility
 - Confirmatory sampling contract underway in accordance with 25
 Pennsylvania Code, Section 245.310 of the Department of Environmental
 Protection (DEP)'s Rules and Regulations
- Results will be provided in a Supplemental Remedial Investigation Report and a Site Characterization Report in accordance with:
 - Closure Requirements for Aboveground Storage Tank Systems Technical Guidance Number 263-4200-001 (PADEP, 2017)
 - Pennsylvania Code, Chapter 245-310 Site Characterization Report
- POC: Ms. Margaret Patterson: margaret.patterson@us.af.mil



Privet Road Compound



- Former waste management area for Naval Air Station Joint Reserve Base Willow Grove
- Sampling completed in 2017 indicates trichloroethene (TCE) and tetrachloroethene (PCE) exist in the groundwater but levels are below maximum contaminant levels (MCL) set by the U.S. Environmental Protection Agency for drinking water quality
- Leidos, Inc. is contracted for continued long-term monitoring. Biannual groundwater sampling and land use control inspections will continue to be conducted pending a final site remedy
- Second Five-Year Review for Privet Road groundwater contamination was finalized in September 2018 and is available on the ANG Admin Record

PFOS/PFOA on Horsham AGS





- In 2015, ANG completed a Preliminary Assessment of potential PFOS/PFOA release sites at the Horsham Air Guard Station (AGS). Ten potential source areas identified in the PA include:
 - Buildings that contained foam fire suppression systems
 - Areas that may have received runoff from foam releases
 - Stormwater sediment basin
 - Former waste water treatment plant
 - Former storage area for wastewater treatment sludge
 - These potential source areas are being further investigated by Leidos in a PFOS/PFOA Facility Investigation



Potential PFOS/PFOA Source Areas







Field Investigation Update



- GW sampling event conducted in March 2018
- Joint gauging event conducted 8-9 March 2018
- Baseflow SW sampling conducted 19 March 2018
- Rain event SW sampling conducted 28-29 June 2018





Reporting Update



- Documents available on Administrative Record
 - Final Facility Investigation Report
 - Final Groundwater Monitoring Reports for December 2017 Sampling Event
 - Final Groundwater Monitoring Reports for March 2018 Sampling Event.
 - http://afcec.publicadmin-record.us.af.mil/Search.aspx
- Draft Final Stormwater Study Tech Memo submitted September 2018.
 Awaiting comments from EPA.
- Final Conceptual Design Report submitted to ANG.
- NPDES application submitted to PADEP 28 August.
 - Public notices submitted to township, county, and local newspaper
 - Awaiting comments from PADEP.





Surface Water Data Findings



- Study results indicate widespread detections of PFCs at Horsham AGS and in the regional watershed.
- The highest concentrations are observed within Horsham AGS and, in general, decrease with distance from Horsham AGS.
- Conclusions include:
 - Elevated PFC concentrations flow onto Horsham AGS from Willow Grove. At SW04 flows continue in dry weather.
 - Discharge of contaminated groundwater occurs within Horsham AGS and offsite.
 - Basin treatment system reduces (but does not eliminate) PFC concentrations discharges from the basin.
 - Concentrations increase downgradient of confluences with tributaries closer to Horsham AGS. PFCs also detected in upstream sample locations prior to confluence with impacted streams.
 - Potential residual sources contributing to PFC concentrations at sampling locations



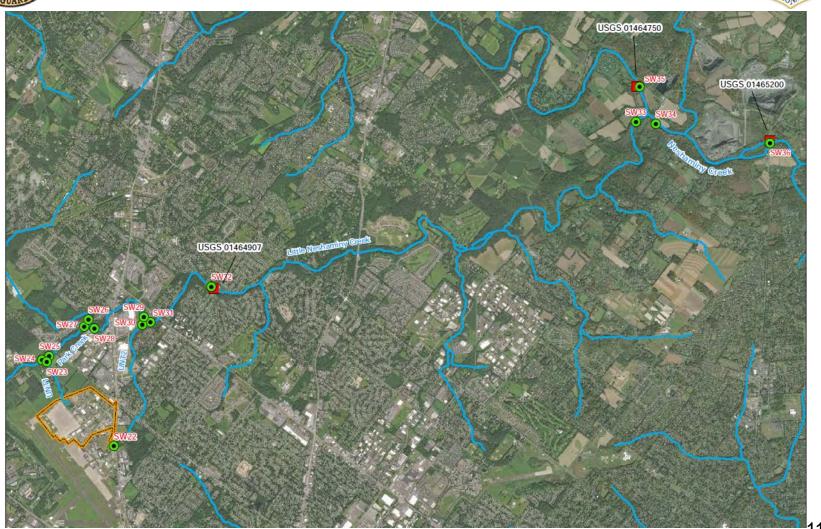
Surface Water Sampling Locations



Surface Water Sampling Locations









Surface Water: Recommendations



- Additional investigation to further characterize the nature and extent of PFC contamination to surface water at Horsham AGS.
- Evaluate the source of PFCs at interior sampling locations. Likely due to infiltration of contaminated groundwater, but need to evaluate the potential for residual sources at Horsham AGS.
- Additional investigation to determine the source of PFCs at locations SW12, SW13, SW14, SW20, and SW21.
- Enhanced treatment of surface water discharge from Basin.





Groundwater Data Update



- Gauging conducted 8-9 March 2018
 - Semi-confined multilayer aquifer system, subdivided into four zones for contouring
 - Gradients trends northwest in each zone
- Sampling event conducted 5-15 March, 2018
 - Concentrations similar to previous events
 - 78 of 85 locations exceeded 70 ng/l (combined PFOA/PFOS)
 - Highest concentrations found in three general areas: along the southern boundary, near Building 335, and near Building 201.
 - Highest concentrations at PMW01, Zones A, B, and C: 329,500 ng/l, 147,400 ng/l, and 186,900 ng/l, respectively.
 - Next highest concentration at IMW-06 (49,000 ng/L) along the southern boundary).
 - Four wells near Buildings 201 and 335 contained concentrations above 10,000 ng/L.
- No additional sampling or gauging planned at this time.



GW Results: March 2018



PFOS/PFOA in Surface Water on Horsham AGS





- PFOS/PFOA has been detected in surface water leaving the Horsham Air Guard Station. This water flows from a storm water detention basin on the northwest boundary of the Base to Park Creek which flows to the Little Neshaminy Creek.
 - ANG is taking action to reduce this release of PFOS/PFOA to the Creek:
 - An updated carbon filtration system was installed on the outfall in August 2018 replacing the original system from September 2017.
 - The system is designed to reduce dry weather flow PFOS/PFOA concentrations to below 70 PPT. Most recent sampling indicates effluent from the system is 7 PPT for PFOS and PFOA.
 - Additional funding was received in September 2018 to increase capacity of the surface water treatment system and improve efficiency of the stormwater basin.

PFOS/PFOA in Drinking Water





- The Air National Guard has a \$13.5 million Cooperative Agreement with Warrington Township to:
 - Connect residents with PFOS/PFOA impacted drinking water wells above the Health Advisory to municipal water and abandon the impacted private wells
 - Install water mains as needed
 - Installation and maintenance of carbon filters on five Township wells
 - Install municipal water system interconnections with North Wales Water Authority to ensure Warrington Township has adequate access to water until carbon filtration is installed on municipal wells



Private Well Sampling

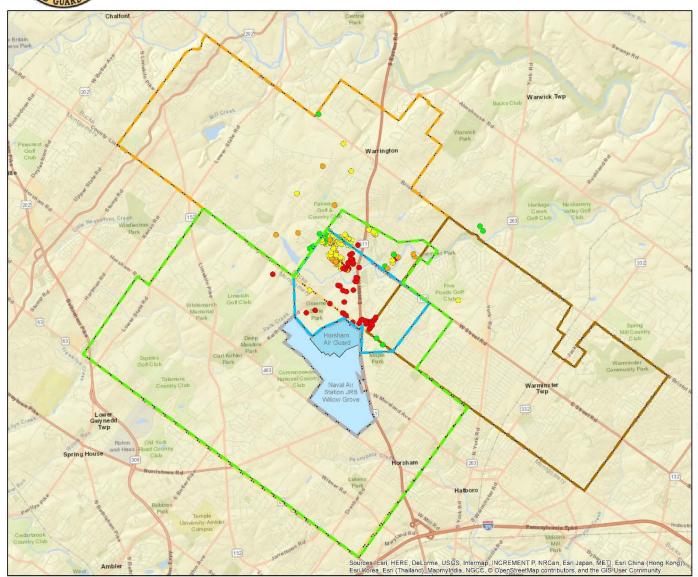


- ANG has contract in place with Wood (formerly Amec Foster Wheeler)
 to provide PFOS/PFOA testing of private drinking water wells and
 supply bottled water to properties with PFOS/PFOA at or above the
 lifetime health advisory level (HAL) for residents within our area of
 responsibility in Horsham, Warminster, and Warrington
 - The number of private wells sampled by ANG are:
 - Horsham: 5, all above HAL; 4 have been connected to municipal water (remaining one not in use)
 - Warrington: 150, 46 are above HAL; 33 have been connected
 - Warminster: 12*, 11 are above HAL; 8 have been connected
 - *Some of these properties are on Valley Road with Warminster mailing addresses but are located in Warrington Township
- Sampling contact for ANG area of responsibility: David Side at david.side@woodplc.com or (610) 877-6111




Private Well Sampling Map






PFC Sample Location Map as of April 2018

Horsham Air Guard Station Horsham and Warrington Township



Warminster Township

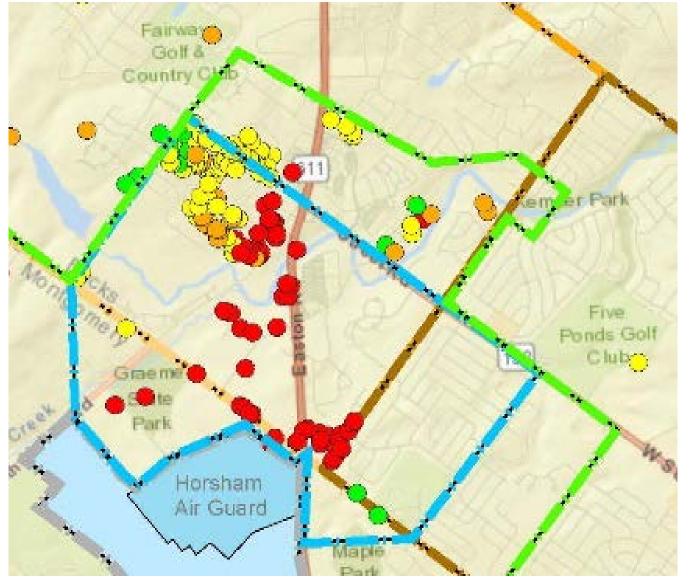
(610) 828-8100





Private Well Sampling Map









Questions?

Keith Freihofer keith.e.freihofer.civ@mail.mil 240-612-8762

Air National Guard Administrative Record: http://afcec.publicadmin-record.us.af.mil/Search.aspx select "Air National Guard", then "Horsham AGS", then click Search