Restoration Advisory Board Horsham Air Guard Station February 15, 2017



Dennis Pinigis Senior Program Manager Air National Guard Readiness Center Joint Base Andrews, MD dennis.j.pinigis.civ@mail.mil

ARGUARD Environmental Restoration Program Sites



Air Force ST-01 POL

- Former Air Force Reserve Petroleum Tank Area
 - Site originated from a jet fuel spill in the 1970's
 - Injections of persulfate and Epsom salt replaced the biosparge system in 2016
 - Petroleum tanks were dismantled in 2016 allowing for removal of any petroleum impacted soil that may be present under the tanks. 175 tons of presumed petroleum impacted soil removed from beneath tanks and disposed of at licensed facility. Confirmatory sampling programmed for 2018.

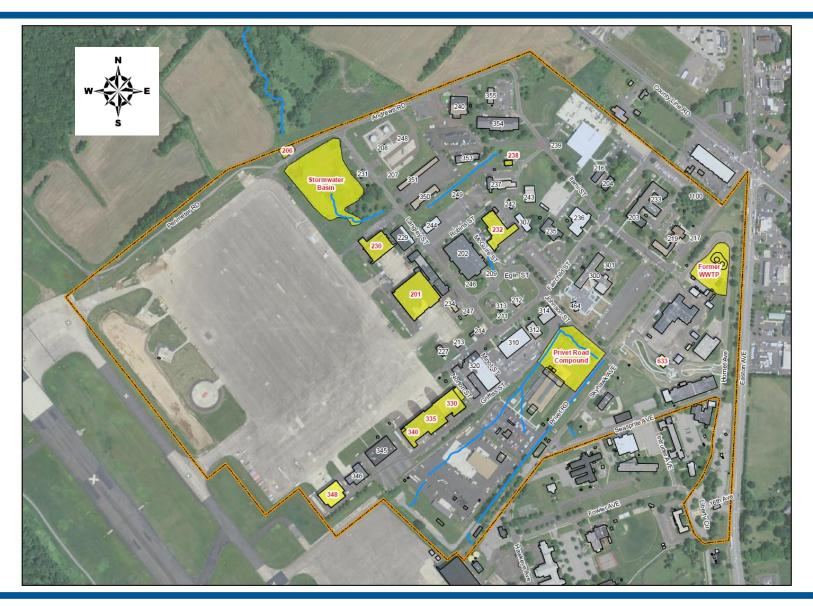
Privet Road Compound

- Former waste management area for Naval Air Station Joint Reserve Base Willow Grove
- Sampling completed in June 2016 indicates very low levels of trichloroethene (TCE) and tetrachloroethene (PCE) exist in the groundwater; however, both TCE and PCE were below maximum contaminant levels set by the U.S. Environmental Protection Agency for drinking water quality
- Leidos, Inc. is contracted for continued long-term monitoring. Biannual groundwater sampling and land use control inspections will continue to be conducted pending a final site remedy

PFCs on Horsham AGS

- In 2015, ANG completed a Preliminary Assessment of potential perfluorinated compound (PFC) release sites at the Horsham Air Guard Station (AGS)
- Ten potential PFC source areas identified in the PA include:
 - Buildings that contained foam fire suppression systems
 - Areas that may have received runoff from foam releases
 - Stormwater sediment basin
 - Former waste water treatment plant
 - Former storage area for wastewater treatment sludge

AIRGUARD Potential PFC Source Areas



ARGUARD

- Initial results reported in Technical Memorandum (soil, surface water, sediment, existing wells, and tank sampling). Draft Memo – June 2016, Final Memo – October 2016.
- Shallow (11), intermediate (8), and deep (7) wells installed. Shallow wells sampled, intermediate and deep sampling completed.
- Rock coring and geophysical logging at perimeter multiport well locations completed.
- Geophysical logging conducted at 15 locations
- Packer Testing conducted at base supply wells and a deep monitoring well.
- Draft drilling data, sampling results, and geophysical data provided to PADEP, EPA, and USGS.
- Sampling zones for multiport wells selected in consultation with PADEP, EPA, and USGS.

AIRGUARD Monitoring Well Locations ^{*}leidos



Guarding America - Defending Freedom





- Well installations confirm artesian conditions and confined to semiconfined aquifers.
- Shallow well sample results are similar to pre-existing well results. No new source areas directly indicated.
- Packer test results indicate higher concentrations of PFOA/PFOA in central portion of the NAS-2 borehole. Concentrations at NAS-1 and DMW-07 decline with depth.
- Additional rock sampling indicates PFOS/PFOA not present in rock matrix.
- Rock core samples illustrate the vertical and horizontal heterogeniety in lithology.
- Deep and intermediate well pair along northern boundary indicate low PFOS/PFOA concentrations.
- Deep and intermediate well pair along southern boundary indicate high PFOS/PFOA concentrations.





- Install and sample perimeter multilevel wells.
- Monitoring aquifer response to supply well operation.
- Gauge groundwater levels at site.
- Prepare draft Facility Investigation Report (FIR). Anticipated date for draft is mid-July 2017.
- FIR will contain results and discussion of all Facility Investigation work conducted by Leidos to date.

PFCs in Surface Water on Horsham

- PFCs have been detected in surface water leaving the Horsham Air Guard Station. This water flows through a storm water detention basin on the northwest boundary of the Base to Park Creek which flows to the Little Neshaminy Creek.
- The ANG is investigating this release of PFCs to the Creek:
 - Carbon filtration installed on Base supply wells in July 2016.
 Leaking water supply infrastructure removed from service in late 2016.
 - Artesian conditions are present in groundwater monitoring wells near the storm water basin. Therefore the source to the PFCs in the pond is likely surfacing groundwater.
 - Investigating engineered solutions to filter effluent from detention basin.

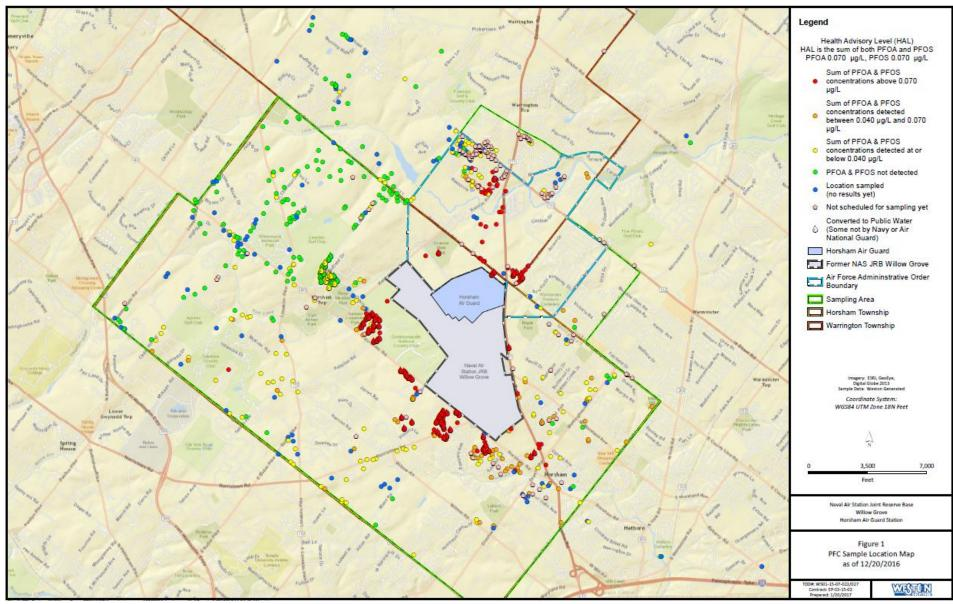
INAL**PFCs in Drinking Water**

- In October 2015, Air National Guard and Warrington Township entered into a \$5.8 million Cooperative Agreement to:
 - Connect residents with Perfluorinated Compound (PFC) impacted drinking water wells above the Health Advisory to municipal water and abandon the impacted private wells. Water connections to begin at end of this month.
 - Install water mains as needed
 - Installation and maintenance of carbon filters on three Township wells
- Cooperative Agreement was expanded in 2016:
 - Address carbon filtration for two more municipal wells taken off line in May 2016 due to lowering the Health Advisory Level to 70 parts per trillion
 - Install municipal water system interconnections with North Wales Water Authority to ensure Warrington Township has adequate access to water until carbon filtration is installed

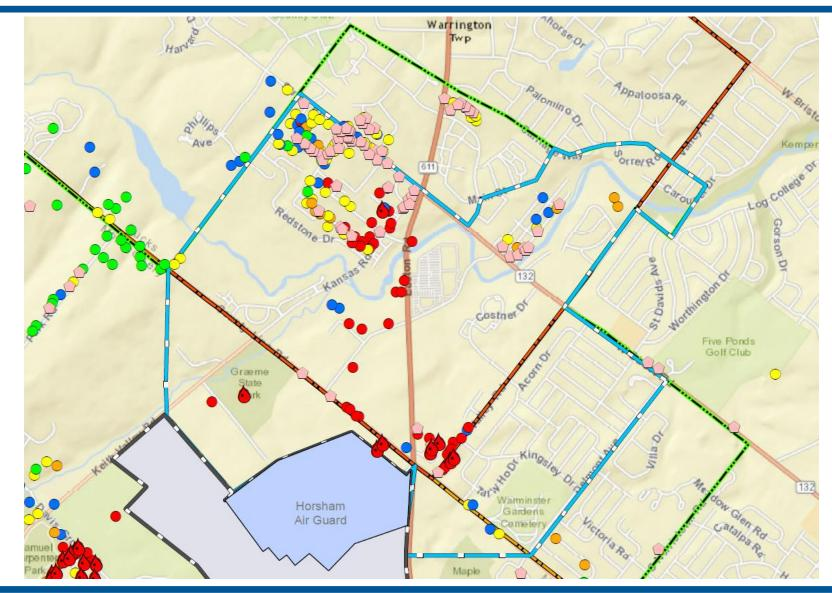
Private Well Sampling

- Interagency Agreement in place with EPA to continue providing PFC testing of private drinking water wells and supplying bottled water to properties with Perfluorinated Compounds at or above the lifetime health advisory level (HAL) for residents within our area of responsibility in Horsham, Warminster, and Warrington Townships
- The number of private wells sampled by ANG are:
 - Horsham Township: 4, all are above HAL; 4 have been connected to municipal water
 - Warrington: 126, 43 are above HAL; 4 have been connected
 - Warminster: 13*, 10 are above HAL; 3 have been connected
 *Some of these properties are on Valley Road with Warminster mailing addresses but are located in Warrington Township
 - Sampling contact for ANG area of responsibility: keith.e.freihofer.civ@mail.mil

AIR GUARD Private Well Sampling Map



ARGUARD Private Well Sampling Map





QUESTIONS?

Air National Guard Administrative Record: http://afcec.publicadmin-record.us.af.mil/Search.aspx select "Air National Guard", then "Horsham AGS", then click Search